NOTICE!!

These documents have been scanned!

Do not place un-scanned documents beneath this notice!

Do not remove this notice from this file!

GPO Jacket No. 560-102 Print Order 61540 Rise Business Services, LLC Job=AZ15 5/22/2019



Box Number= AZ15076



Claim Begin-End: AMC396377-AMC396377

1 Initial Receipt



United States Department of the Interior Bureau of Land Management

BUSINESS & SUPPORT SVCS DIV ONE N CENTRAL AVE SUITE 800 PHOENIX, AZ 85004 -4427

Phone: (602) 417-9200

Receipt

ENTERED INTO COMPUTER

No:

1893349

Transaction #: 1955336

Date of Transaction: 03/26/2009

CUSTOMER: MICHAEL SPRUNGER

PO BOX 38054

LEAMINGTON,UT 84638-0054 US

LINE #	QTY	DESCRIPTION	REMARKS	UNIT PRICE	TOTAL
1	1.00	LOCATABLE MINERALS / MINING CLAIMS- NEW,UNADJUD, ONE OR MORE AUTH NOS / NEW MINING CLAIM PROCESSING FEE \$15 CASES: AMC396377/\$15.00		- n/a -	15.00
2	1.00	LOCATABLE MINERALS / MINING CLAIMS- NEW,UNADJUD, ONE OR MORE AUTH NOS / NEW MINING CLAIM LOCATION FEE \$30 CASES: AMC396377/\$30.00		- n/a -	30.00
3	1.00	LOCATABLE MINERALS / MINING CLAIMS- NEW,UNADJUD, ONE OR MORE AUTH NOS / NEW MINING CLM MAINT FEE \$125 (1993 CASES: AMC396377/\$125.00		- n/a -	125.00
			TOTA	L:	\$170.00

	PAYMENT INFORMATION								
1	AMOUNT:	170.00	POSTMARKED:	03/23/2009					
	TYPE:	TYPE: CHECK RECEIVED: 03/26/20							
	CHECK NO: 6471								
NAME: SPRUNGER, MICHAEL PO BOX 38054 LEAMINGTON UT 84638-0054 US									

REMARKS	

This receipt was generated by the automated BLM Collections and Billing System and is a paper representation of a portion of the official electronic record contained therein.

NOTICE!!

These documents have been scanned! Do not place un-scanned documents beneath this notice! Do not remove this notice from this file!

GPO Jacket No. 560-102 Print Order 61540 Rise Business Services, LLC Job=AZ15 5/22/2019



Box Number= AZ15076



Claim Begin-End: AMC396377-AMC396377

2 Correspondence



NO DOCUMENTS FOUND

NO DOCUMENTS FOUND NO DOCUMENTS FOUND

NOTICE!!

These documents have been scanned!

Do not place un-scanned documents beneath this notice!

Do not remove this notice from this file!

GPO Jacket No. 560-102 Print Order 61540 Rise Business Services, LLC Job=AZ15 5/22/2019



Box Number= AZ15076



Claim Begin-End: AMC396377-AMC396377

3 Transfers



NO DOCUMENTS FOUND

NO DOCUMENTS FOUND NO DOCUMENTS FOUND

NOTICE!!

These documents have been scanned!

Do not place un-scanned documents beneath this notice!

Do not remove this notice from this file!

GPO Jacket No. 560-102 Print Order 61540 Rise Business Services, LLC Job=AZ15 5/22/2019



Box Number= AZ15076



Claim Begin-End: AMC396377-AMC396377

4 Annual Filings



Cholla

i.

3. 4.

UNITED STATES DEPARTMENT OF THE INTERIOR BUREAU OF LAND MANAGEMENT

MAINTENANCE FEE WAIVER CERTIFICATION

FORM APPROVED OMB NO. 1004-0114

Expires: January 31, 2020

BLM RECORDATION SERIAL NUMBER

396377

SEE INSTRUCTIONS ON PAGE 2

- This small miner waiver is filed for the assessment year beginning on September 1, 2019 and ending on September 1, 2020
- 2. The undersigned and all related parties owned ten or fewer mining claims, mill, or tunnel sites located and maintained on Federal lands in the United States of America on September 1, 2019
- 3. The undersigned have performed the assessment work required by law for each mining claim listed prior to filing this waiver and understand that by filing this form, the undersigned must file an affidavit of assessment work with the Bureau of Land Management (BLM) by the December 30th following the filing of this waiver.
- The undersigned understand that if the assessment work obligation has not yet come due under 30 U.S.C. 28 (for those claims in their first assessment year only), a notice of intent to hold reciting this condition must be recorded by the December 30th following the filing of this waiver.
- The undersigned understand that mill and tunnel sites may also be listed on this waiver and be waived from payment of the maintenance fee, and that a notice of intent to hold for these sites is required to be filed with the BLM by the December 30th following the filing of this waiver.
- The undersigned understand and acknowledge that pursuant to 43 U.S.C. 1212 and 18 U.S.C. 1001, the filing or recording of a false, fictitious, or fraudulent document with the BLM may result in a fine of up to \$250,000, a prison term not to exceed five years, or both.
- 7. The mining claims, mill or tunnel sites for which this waiver from payment of the maintenance fees is requested are:

CLAIM OR SITE NAME

J.		m = 2	+20
6.		3 5	200
7.		JUL 18 P 1: 2	
8.	1	≥ 0	
9.		701	7
10.		D N	2
The owner(s) (claimants) of the above mining claims and sites are: Michael Springer (Owner's Name - Please Print)	Dak City Oak City Oak City	(State)	<u>B</u>4649 (Zip Code)
_	(Owne	s Signature)	5115
PO Box 369	Oak City	<u> 4T</u>	84649
(Owner's Mailing Address)	(Спу) •	(State)	(Zip Code)
(Owner's Name - Please Print)	(Owne	r's Signature)	
(Owner's Mailing Address)	(City)	(State)	(Zip Code)
(Owner's Name - Please Print)	(Owne	r's Signature)	
(Owner's Mailing Address)	(City)	(State)	(Zip Code)
Continued on page 2)	1 6 2019		Nu

Michael & Sandra Sprunger PO Box 369 Oak City, UT 84649-0369 396377

State of Utah SS PROOF of LABOR (for Assessment Year 17-18)
County of Millard) (for Assessment Year 17-18)
I, Sandra Sprunger, Geing first duly sworn
deposes and says that she has caused work
to be done on the Cholla Mining Claim,
BLM = 396377 Book-Page = 2009-00674
La rez County, Arizona and coused
labor to be performed and improvements
made thereon as follows: B days work
done Feb 26-Mar 5, 2018 consisting of bandtool
work of two claimants and having a value
of \$4200. About 66 cubic feet of earth
and rock were moved by claimants.
Source of Elaimanis.
Sanga Grunger
subscribed and sworn to before me this call
Subscribed and sworn to before me this 27th day of May, 2018. Sugget Koouman
NOTARY PUBLIC (Notary Public)
PSGGY KOOYMAN D
JANUARY 22, 2019 STATE OF UTAH

My Commission Expires January 22,2019





BLM AZ STATE OFFICE

2018 OCT 18 P 2: 44
PHOENIX, ARIZONA

Bureau of Land Management One N Central Ave, Suite 800 Phoenix, AZ 85004-4427

United States Department of the Interior Bureau of Land Management

DIV OF LANDS, MINRLS & ENERGY ONE N CENTRAL AVE PHOENIX, AZ 85004 -4427 Phone: 602-417-9200

	Receipt
No:	4286885

Transaction #: 4402917

Date of Transaction: 10/19/2018

CUSTOMER:

SANDRA SPRUNGER

PO BOX 369

OAK CITY,UT 84649-0369 US

LINE #	QTY	DESCRIPTION	REMARKS	UNIT PRICE	TOTAL
1	1.00	LOCATABLE MINERALS / MINING CLAIMS- NOT NEW-UNADJUD,ONE AUTH NO. ONLY / MINING CLAIM MONEY RECEIVED CASES: AMC396377/\$15.00	2018 POL/1	- n/a -	15.00
			TOTA	L:	\$15.00

1	AMOUNT:	15.00	POSTMARKED:	N/A	
	TYPE:	CHECK RECEIVED: 10.			
	CHECK NO:	7456			
		SPRUNGER, SANDRA PO BOX 369 OAK CITY UT 84649-0369 US			

REMARKS	

This receipt was generated by the automated BLM Collections and Billing System and is a paper representation of a portion of the official electronic record contained therein.

Amc 39637

Form 3830-2 (January 2017)

UNITED STATES DEPARTMENT OF THE INTERIOR BUREAU OF LAND MANAGEMENT

MAINTENANCE FEE WAIVER CERTIFICATION

FORM APPROVED OMB NO. 1004-0114

Expires: January 31, 2020

SEE INSTRUCTIONS ON PAGE	= 5)
--------------------------	-----	---

This small miner waiver is filed for the assessment	vear	beginning	on September	2018	and ending on Sentember 1 2019	-
The undergrand and all related west	, ,		on orpitalineer	., 2010	and thome on september 1, 2010	

The undersigned understand that if the assessment work obligation has not yet come due under 30 U.S.C. 28 (for those claims in their first assessment year only), a notice of intent to hold reciting this condition must be recorded by the December 30th following the filing of this waiver.

The undersigned understand that mill and tunnel sites may also be listed on this waiver and be waived from payment of the maintenance fee, and that a notice of intent to hold for these sites is required to be filed with the BLM by the December 30th following the filing of this waiver.

The undersigned understand and acknowledge that pursuant to 43 U.S.C. 1212 and 18 U.S.C. 1001, the filing or recording of a false, fictitious, or fraudulent document with the BLM may result in a fine of up to \$250,000, a prison term not to exceed five years, or both.

CLAIM OR SITE NAME	BLM	RECORDATION SERIA	AL NUMBER
Challa	/ 30	6377	
		192.1	
	AND THE RESERVE OF THE PERSON		co
			<u> </u>
		m c	ND.
	***************************************	×	S.C.
	A CONTRACTOR OF THE CONTRACTOR	D	32
Charle has any Awar at		- R 0	
A de la companya de l		3 13	7
	The state of the s	<u> </u>	
wher(s) (claimants) of the above mining claims and sites are:			3 * 4
N.1 15	. 1.11.5		
Nichael Sprunger (Owner's Name - Please Print)	While of	rung	A STATE OF THE STA
PD B 310	While Sp.	Owner's Signature)	Delevia
PO Box 369 (Owner's Mailing Address)	Jak City	(State)	(7 in Code)
Sandra Sprunger (Owner's Name-Please Print)	Semalra. Danie	1407	
(Owner's Name - Please Print)	2000	wner's Signature)	
PO Box 369	Date City	UT	8464
(Owner's Mailing Address)	Sandra Sprus Dat C. Ly (City)	(State)	(Zip Code)
(Owner's Name - Please Print)	(0	Owner's Signature)	
(Owner's Mailing Address)	(City)	(State)	(Zip Code)
1n3			
(Owner's Name - Please Print)	TER- (C	Owner's Signature)	
(Owner's Mailing Address)	SEP 0.5 2018 (City)	(State)	(Zip Code)
inued on page 2)			(======================================

he undersigned and all related parties owned ten or fewer mining claims, mill, or tunnel sites located and maintained on Federal lands in the United States of America on September 1, 2018

The undersigned have performed the assessment work required by law for each mining claim listed prior to filing this waiver and understand that by filing this form, the undersigned must file an affidavit of assessment work with the Bureau of Land Management (BLM) by the December 30th following the filing of this waiver.

to R.H. Butter Cox t T



BLM AZ STATE OFFICE

2018 JUL 19 P 2: 12

Bureau of Land Management Arizona State Office One North Central Avenue, Suite 800 Phaenix, AZ 85004-4427

396377

Pase 1 of 1
Requested By: Sandra Sprunser
SHELLY D BAKER, RECORDER
OFFICIAL RECORDS OF LA PAZ COUNTY, AZ
07-19-2017 02:55 PM Recording Fee \$15.00

Michael & Sandra Sprunger PO Box 369 Oak City, UT 84649-0369

	The second secon
State of Utah SS (County of Millard)	PROOF of LABOR for Assessment Year 16-17)
to be done on the	ing first duly sworn tshe has caused work halla Mining Claim,
La Paz County, Ariz labor to be performe	K-Page "2009-00674", some and caused d and improvements
done Jan 28-Feb 4 , 2017 work by 2 claimants	consisting of handtool
of \$1,200. About 54 and rock were moved	cubic teet of parth
Subscribed and sworm	
NOTARY PUBLIC STEVEN D BUTLER 674495 COMMISSION EXPIRES FEBRUARY 6, 2018	(Notary Public) esiding at Dillo DH
My Commission Expires	The state of the s
	FNTEREN XX 1 2

BLM AZ STATE OFFICE

ZOIT OCT 24 P 3: 08

SALT LAKE CITY UT 840



Burea of Land Management Arizona State Office One N Central Ave., Suite 800 Phoenix, AZ 85004-4427

United States Department of the Interior Bureau of Land Management

Receipt

DIV OF LANDS, MINRLS & ENERGY ONE N CENTRAL AVE PHOENIX, AZ 85004 -4427 Phone: 602-417-9200

No:

4002735

Transaction #: 4113192
Date of Transaction: 10/25/2017

CUSTOMER:

MICHAEL SPRUNGER
PO BOX 369
OAK CITY,UT 84649-0369 US

LINE #	QTY	DESCRIPTION	REMARKS	UNIT PRICE	TOTAL
1	1.00	LOCATABLE MINERALS / MINING CLAIMS- NOT NEW-UNADJUD,ONE AUTH NO. ONLY / MINING CLAIM MONEY RECEIVED CASES: AMC396377/\$10.00	POL 2017/1	- n/a -	10.00
	TOTAL: \$10.00				

	PAYMENT INFORMATION					
1	AMOUNT:	10.00	POSTMARKED:	N/A		
	TYPE:	CHECK	RECEIVED:	10/24/2017		
	CHECK NO:	7410				
	NAME:	SPRUNGER, MICHAEL		. *		
		PO BOX 369				
		OAK CITY UT 84649-0369 US				

REMARKS	

This receipt was generated by the automated BLM Collections and Billing System and is a paper representation of a portion of the official electronic record contained therein.

Form 3830-2 (January 2017)

UNITED STATES DEPARTMENT OF THE INTERIOR BUREAU OF LAND MANAGEMENT

MAINTENANCE FEE WAIVER CERTIFICATION

FORM APPROVED OMB NO. 1004-0114 Expires: January 31, 2020

SEE INSTRUCTIONS ON PAGE 2

- This small miner waiver is filed for the assessment year beginning on September 1, 2017 and ending on September 1, 2018
- The undersigned and all related parties owned ten or fewer mining claims, mill, or tunnel sites located and maintained on Federal lands in the United States of America on September 1, 2017
- The undersigned have performed the assessment work required by law for each mining claim listed prior to filing this waiver and understand that by filing this form, the undersigned must file an affidavit of assessment work with the Bureau of Land Management (BLM) by the December 30th following the filing of this waiver.
- The undersigned understand that if the assessment work obligation has not yet come due under 30 U.S.C. 28 (for those claims in their first assessment year only), a notice of intent to hold reciting this condition must be recorded by the December 30th following the filing of this waiver.
- The undersigned understand that mill and tunnel sites may also be listed on this waiver and be waived from payment of the maintenance fee, and that a notice of intent to hold for these sites is required to be filed with the BLM by the December 30th following the filing of this waiver.
- The undersigned understand and acknowledge that pursuant to 43 U.S.C. 1212 and 18 U.S.C. 1001, the filing or recording of a false, fictitious, or fraudulent document with the BLM may result in a fine of up to \$250,000, a prison term not to exceed five years, or both.
- 7. The mining claims, mill or tunnel sites for which this waiver from payment of the maintenance fees is requested are:

CLAIM OR SITE NAME	BLM RECOR	DATION SERIAL	NUMBER
Cholla	/ 3963	77	

			1.10
		0 -	
			142
·		<u> </u>	
		S T	
· COUNTY SEARCH OF MINES OF	1023002.3		
0.		W	5
AkA MICE S. (Owner's Name - Please Print) PD Box 369 (Owner's Mailing Address) Sandra Sorunger (Owner's Name - Please Print) PD Box 369 (Owner's Mailing Address)	Oak City (City) Sandra Sorung (Owner's Oak City)	(State)	8464 (Zip Code) 8464 (Zip Code)
(Owner's Name - Please Print) SEP 0 1 2017		Signature)	
(Owner's Mailing Address)	(City)	(State)	(Zip Code)
(Owner's Name - Please Print)	(Owner's	Signature)	
(STATE STATE STATE)			

PROVOUT 846 10 JUL 2017 PM-1 T



PHUEMIX, ARIZONA 5011 705 13 P 3: 09

BLM AZ STATE OFFICE RECEIVED

Bureau of Land Management One N. Central Avenue, Suite 800 Phoenix, AZ 85004-4427

85004\$4427 CO41

UNITED STATES DEPARTMENT OF THE INTE BUREAU OF LAND MANAGEMENT

MC NATIONWIDE CLAIMANT LISTING September 01, 2017

		AZ	UT	National
	Cust	CLAIMAN	CLAIMAN	Total
SPRUNGER MICHAEL PO BOX 369 OAK CITY, UT 84649-0369	-		1	1
SPRUNGER MIKE PO BOX 369 OAK CITY, UT 84649-0369		1		1
SPRUNGER SANDRA PO BOX 369 OAK CITY, UT 84649-0369		1	1	2

Michael & Sandra Sprunger PO Box 369 Oak City, UT 84649-0369

396377

State of Utah SS PROOF of LABOR (for Assessment Year 15-16)
I, Sandra Sprunger, Geing first duly sworn deposes and says that she has caused work
deposes and says that she has caused work
To be done on the Chola Mining Claim, BLM = 396377 Book-Page = 2009-00674
Ja Ros C 1, Sook-Page 2009-00674
THE PROPERTY OF THE PARTY OF TH
labor to be performed and improvements
TO T
work by 2 claimants
of \$ 900. About 35 cubic feet of earth
and rock were moved by claimants.
Sancins Springer
Subscribed and sworn to before me the 10th
Subscribed and sworn to before me this 10th day of July, 2016. Teopy touman (Notary Public)
(Notary P. 7.18)
SEGGY KODYNAM RESIDING OF DIA
BONGARDSHOM EDOPHIES Residing at De Ha LIT
My Commission Fraires TAN 22 2019



Mike R. Sprunger PO Box 369 Oak City, UT 84649-0369 PROVOUT 846



BLM- Arizona State Office One N Central Ave, Suite 800 Phoenix, AZ 85004-1

*1111 1, ..

United States Department of the Interior Bureau of Land Management

Receipt

DIV OF LANDS, MINRLS & ENERGY ONE N CENTRAL AVE PHOENIX, AZ 85004 -4427 Phone: 602-417-9200

No:

3692958

Transaction #: 3797555

Date of Transaction: 11/04/2016

CUSTOMER:

SANDRA SPRUNGER

PO BOX 369

OAK CITY,UT 84649-0369 US

LINE #	QTY	DESCRIPTION	REMARKS	UNIT PRICE	TOTAL
1	1.00	LOCATABLE MINERALS / MINING CLAIMS- NOT NEW-UNADJUD,ONE AUTH NO. ONLY / MINING CLAIM MONEY RECEIVED CASES: AMC396377/\$10.00	POL (1) 2016	- n/a -	10.00
			TOTA	AL:	\$10.00

	PAYMENT INFORMATION					
1	AMOUNT:	10.00	POSTMARKED:	10/31/2017		
	TYPE:	CHECK	RECEIVED:	11/03/2016		
	CHECK NO:	7353				
	NAME:	SPRUNGER, MICHAEL PO BOX 369 OAK CITY UT 84649-0369 US				

REMARKS	

This receipt was generated by the automated BLM Collections and Billing System and is a paper representation of a portion of the official electronic record contained therein.

Form 3830-2 (October 2013)

UNITED STATES DEPARTMENT OF THE INTERIOR BUREAU OF LAND MANAGEMENT

FORM APPROVED OMB NO. 1004-0114

Expires: October 31, 2016

BLM RECORDATION SERIAL NUMBER

MAINTENANCE FEE WAIVER CERTIFICATION

SEE INSTRUCTIONS ON PAGE 2

- This small miner waiver is filed for the assessment year beginning on September 1, 2016 and ending on September 1, 2017
- 2. The undersigned and all related parties owned ten or fewer mining claims, mill, or tunnel sites located and maintained on Federal lands in the United States of America on September 1, 2016
- 3. The undersigned have performed the assessment work required by law for each mining claim listed prior to filing this waiver and understand that by filing this form, the undersigned must file an affidavit of assessment work with the Bureau of Land Management (BLM) by the December 30th following the filing of this waiver.
- 4. The undersigned understand that if the assessment work obligation has not yet come due under 30 U.S.C. 28 (for those claims in their first assessment year only). a notice of intent to hold reciting this condition must be recorded by the December 30th following the filing of this waiver.
- 5. The undersigned understand that mill and tunnel sites may also be listed on this waiver and be waived from payment of the maintenance fee, and that a notice of intent to hold for these sites is required to be filed with the BLM by the December 30th following the filing of this waiver.
- The undersigned understand and acknowledge that pursuant to 43 U.S.C. 1212 and 18 U.S.C. 1001, the filing or recording of a false, fictitious, or fraudulent document with the BLM may result in a fine of up to \$250,000, a prison term not to exceed five years, or both.
- 7. The mining claims, mill or tunnel sites for which this waiver from payment of the maintenance fees is requested are:

CLAIM OR SITE NAME

1. Cholla	396377	V
2.	- CD	
3.	P 20 1	
4.		
5.		
6.	8 6 S	
7.	TO CONTRACTOR OF THE PROPERTY	
8.	w H	
9.	- O	
10.		4
The owner(s) (claimants) of the above mining claims and sites are:		
	1 2 -	
Michael Sprunger (Owner's Name - Please Print)	Oak City UT 84	
(Owner's Name - Please Print)	(Owner's Signature)	
PO Box 369	Oak City UT 89	1649
(Owner's Mailing Address)	(City) (State) (Z	ip Code)
Sandra Sprunger *	Sand. San	
Sandra Sprunger (Owner's Name - Please Print)	(Owner's Signature)	Market Control of Cont
PD Box 369	Sandra Sprunger (Owner Signature) Oak City (City) (City) (City) (City)	4/249
(Owner's Mailing Address)	(City) (State) (Z	ip Code)
(Owner's Name - Please Print)	(Owner's Signature)	
(0-) M ::: 1 H :: 1		
(Owner's Mailing Address)	(City) (State) (Z	ip Code)
	- N	
(Owner's Name - Please Print)	(Owner's Signature)	
(Owner's Mailing Address)		Cip Code)
(Continued on page 2)		N

AMDIBA-XIM30H9

Michael and Sandra Sprunger
PO Box 369
Oak City, UT 84649-0369

05 VINC 500 EN 1 T



US Dept. of the Interior

Bureau of Land Managements

Arizona State Office

1 North Central Avenue, Suite 8007

Phoenix, AZ 85004

396377

2015-02609
Page 1 of 1
Requested By: Michael Sprunger
SHELLY D BAKER, RECORDER
OFFICIAL RECORDS OF LA PAZ COUNTY, AZ
08-06-2015 11:35 AM Recording Fee \$15.00

Michael & Sandra Sprunger PO Box 369 Oak City, UT 84649-0369

State of Utah SS PROOF of LABO County of Millard (for Assessment Year I, Sandra Sprunger, Geing first duly sw deposes and says that the has caused to be done on the Cholla Mining CI BLM 396377, Book-Page \$2009-00 La Paz County, Arizona and cause labor to be performed and improve med made thereon as follows: 9 days w done Feb 2-11, 2015 consisting of hame diaging by 2 claimants and having a of \$1350. About 40 cubic feet of ea and rock were moved by claimants. Sendra Aprunger	orn oim 674 d nts	k	in the second second
Subscribed and sworm to before me this day of Alloust & 2015. (Notary Public Residing at Data UT MANANTY ER, EDID BYATE OF LITTLE IN THE STATE OF LITTLE IN THE	31	.9	
My Commission Expires JAN. 22, 2019 RAM RECEIPT # 3428143	PHOTNIX: ARIZONA	2015 NOV -6 P 2: 07	BLM / 7 STAT OFFICE



RECEIVED OFFICE
2015 NOV -6 P 2: 05
PHOENIX. ARIZONA

Bureau of Land Management Arizona State Office One N Central Ave, Suite 800 Phoenix, AZ 85004-4427

United States Department of the Interior Bureau of Land Management

Receipt

LANDS/RECREATION & PLANNING ONE N CENTRAL AVE PHOENIX, AZ 85004 -2203 Phone: 602-417-9200

No:

3428143

Transaction #: 3527181
Date of Transaction: 11/09/2015

CUSTOMER:

SANDRA SPRUNGER
PO BOX 369
OAK CITY,UT 84649-0369 US

LINE #	QTY	DESCRIPTION	REMARKS	UNIT PRICE	TOTAL
1	1.00	LOCATABLE MINERALS / MINING CLAIMS- NOT NEW-UNADJUD,ONE AUTH NO. ONLY / MINING CLAIM MONEY RECEIVED CASES: AMC396377/\$10.00	POL - 1 2015	- n/a -	10.00
			TOTA	AL:	\$10.00

PAYMENT INFORMATION							
1	AMOUNT:	10.00	POSTMARKED:	11/03/2015			
	TYPE:	CHECK	RECEIVED:	11/06/2015			
	CHECK NO:						
	NAME:						
2	PO BOX 369						
		OAK CITY UT 84649-0369 US					

REMARKS	

This receipt was generated by the automated BLM Collections and Billing System and is a paper representation of a portion of the official electronic record contained therein.



Form 3830-2 (October 2013)

DEPARTMEN I OF THE INTERIOR BUREAU OF LAND MANAGEMENT

FORM APPROVED OMB NO. 1004-0114 Expires: October 31, 2016

SEE INSTRUCTIONS ON PAGE 2

MAINTENANCE FEE WAIVER CERTIFICATION

- This small miner waiver is filed for the assessment year beginning on September 1, **2015** and ending on September 1, **2016**.
- The undersigned and all related parties owned ten or fewer mining claims, mill, or tunnel sites located and maintained on Federal lands in the United States of America on September 1, 2015.
- 3. The undersigned have performed the assessment work required by law for each mining claim listed prior to filing this waiver and understand that by filing this form, the undersigned must file an affidavit of assessment work with the Bureau of Land Management (BLM) by the December 30th following the filing of this waiver.
- 4. The undersigned understand that if the assessment work obligation has not yet come due under 30 U.S.C. 28 (for those claims in their first assessment year only), a notice of intent to hold reciting this condition must be recorded by the December 30th following the filing of this waiver.
- 5. The undersigned understand that mill and tunnel sites may also be listed on this waiver and be waived from payment of the maintenance fee, and that a notice of intent to hold for these sites is required to be filed with the BLM by the December 30th following the filing of this waiver.
- The undersigned understand and acknowledge that pursuant to 43 U.S.C. 1212 and 18 U.S.C. 1001, the filing or recording of a false, fictitious, or fraudulent document with the BLM may result in a fine of up to \$250,000, a prison term not to exceed five years, or both.

CLAIM OR SITE NAME	/ BLM REC	ORDATION SERIA	L NUMBER
. Cholla	396	377	
2.			
3.			
4.			
5.			
5.		PHO 255	* a
7.		AUG AN	3
3.		× 1 Sc)
9.		D J	
10.		TO THE	3
Γhe owner(s) (claimants) of the above mining claims and sites are:		<u>Ş</u>	
Michael Sprunger (Owner's Name - Please Print) PD Box 369 (Owner's Mailing Address) Sandra Sprunger (Owner's Name - Please Print) PD Box 369 (Owner's Mailing Address)	Michael Sy (Owne Oak City (City) Sandra Spru (Owne Oak City (City)	(State)	ZH&49 (Zip Code) S4649 (Zip Code)
(Owner's Name - Please Print)	(Owne	r's Signature)	
(Owner's Mailing Address)	(City)	(State)	(Zip Code)
(Owner's Name - Please Print)	(Owne	r's Signature)	-
(Owner's Mailing Address)	0 3 2519 (City)	(State)	(Zip Code)
Continued on page 2)	Ma		Nn

(Owner's Name - Please Print)	(Owr	(Owner's Signature)			
(Owner's Mailing Address)	(City)	(State)	(Zip Code)		
(Owner's Name - Please Print)	(Owr	ner's Signature)			
(Owner's Mailing Address)	(City)	(State)	(Zip Code)		
(Owner's Name - Please Print)	(Owr	ner's Signature)	I A		
(Owner's Mailing Address)	(City)	(State)	(Zp Code)		
(Owner's Name - Please Print)	(Owr	ner's Signature)	PH PH		
(Owner's Mailing Address)	(City)	(State)	(Zip Code)		

18 U.S.C. 1001 and 43 U.S.C. 1212 make it a crime for any person knowingly and willfully to make to any department or agency of the United States any false, fictitious or fraudulent statements or representations as to any matter within its jurisdiction.

INSTRUCTIONS

- 1. This certification is made under the provisions of 43 U.S.C. § 1744 and 30 U.S.C. §28-28k and the regulations thereunder (43 CFR Part 3830).
- 2. The claimant(s) must fill in the dates in paragraph 1 for the beginning and ending of the assessment year for which this waiver is sought.
- 3. The claimant(s) must fill in the date in paragraph 2 for the beginning of the assessment year for which this waiver is sought.
- 4. All claim and site names and BLM serial numbers must be listed for the mining claims, mill sites, and tunnel sites for which the waiver is sought.
- 5. All owners of the mining claims, mill sites, and tunnel sites and their addresses must be given.
- 6. This waiver form must be signed by all the claimants or their designated agent, in original form. If an agent is designated, a notarized designation of agent, signed by all of the claimants with proper address given, must be submitted with this waiver.
- 7. This form must be filed no later than September 1st for the upcoming assessment year in the BLM State Office where the mining claims or sites are recorded, or the waiver cannot be granted by the BLM. (Example: To obtain a waiver for the assessment year 2012, which begins on September 1, 2011, you must qualify for and file for a waiver no later than September 1, 2011, in the proper BLM State Office.)
- 8. For all mining claims which require assessment work, you must record an affidavit of labor on or before the December 30th immediately following the filing of this waiver. For all other mining claims or sites waived, you must record a notice of intent to hold on or before the December 30th immediately following the filing of this waiver.
- 9. Mill and tunnel sites may also be listed on this waiver and be waived from payment of the maintenance fee. A notice of intent to hold for these sites is required to be filed by the December 30th following the filing of this waiver.

FOR OFFICIAL USE ONLY	

Michael & Sandra Sprunger PO Box 369 Oak City, UT 84649-0369

PROVO LIT 846 03 AUG 2015 FM 1 L



Rose-Breasted Grosbeak

RECEIVED BLM AZ STATE OFFICE

2015 AUG -b P 2: 4 b

PHOENIX, ARIZONA

arizona B&M State Office

One north Central are, Suite 800

Phoenix, ag

85004-4427

85004\$4427

ւգեղությելիկելորթյեսնինյելորեւգորելիի

Pase 1 of 1
Requested P. Michael & Sandra Sprunser
SHELLY D BAKER, RECORDER
OFFICIAL RECORDS OF LA PAZ COUNTY, AZ
07-14-2014 03:22 PM Recordins Fee \$15.00


Michael & Sandra Sprunger PO Box 369 Oak City, UT 84649-0369

State of Utah SS County of Millard SS	PROOF of LABOR (for Assessment Year 1/3-1/4)
I, Sandra Sprunger	Geing first duly sworn
deposes and save	that she has caused work
to be done on the	Cholla Mining Claim_,
BLM # 396377 F	Book-Page # 2009-00674
La Paz County	Arizona and caused
labor to be perfor	med and immunity
made thereon as.	med and improvements
done Teb 5-8 20	follows: 4 days work
digging by 2 chim	consisting of hand tool
of \$ 600 About	ints and having a value 20 cubic feet of earth
and rock were mo	ved by alain to
	Sandra Sprunger
Subscribed and su	some to believe the o
day of July 2014	form to before me this 3
day of July , 2014	(N) I Dill
NOTARY PUBLIC STEVEN LARSEN	1 (140 IATY FUGITE)
666903 COMMISSION EXPIRES	Residing at DoHackt
JULY 08, 2017 STATE OF UTAH	
My Danieri -	PHOE 0
My Commission Exp	res 07/08/2017 = 9
	ARIZONA
	P 2:
	NTEREN S OF A
	NOV O O COM



PROVO UT 846

28 OCT 2014 PM 2 T



2014 OCT 30 P 1:55

PHOENIX. ARIZONA Arizona BLM State Office One N Central Ave, Suite 800 Phoenix, AZ 85004-4427

United States Department of the Interior Bureau of Land Management

Receipt

LANDS/RECREATION & PLANNING ONE N CENTRAL AVE PHOENIX, AZ 85004 -2203

OAK CITY,UT 84649-0369 US

No:

3159775

Phone: 602-417-9200

Transaction #: 3252306
Date of Transaction: 10/31/2014

CUSTOMER:

MICHAEL SPRUNGER
PO BOX 369

LINE #	QTY	DESCRIPTION	REMARKS	UNIT PRICE	TOTAL
1	1.00	LOCATABLE MINERALS / MINING CLAIMS- NOT NEW-UNADJUD,ONE AUTH NO. ONLY / MINING CLAIM MONEY RECEIVED CASES: AMC396377/\$10.00	POL 2014/1	- n/a -	10.00
			TOTA	AL:	\$10.00

	PAYMENT INFORMATION							
1	AMOUNT:	10.00	POSTMARKED:	10/28/2014				
	TYPE:	CHECK	RECEIVED:	10/30/2014				
	CHECK NO:	7213						
	NAME:	SPRUNGER, MICHAEL						
		PO BOX 369						
		OAK CITY UT 84649-0369 US		,				

REMARKS	
FOR NEXT ASSESSMENT YEAR, PLEASE USE CURRENT FORM - THANK YOU	

This receipt was generated by the automated BLM Collections and Billing System and is a paper representation of a portion of the official electronic record contained therein.

Form 3830-2 (October 2013)

Cholla

1. 2. 3. *-4.

NITED STATES DEPARTMENT OF THE INTERIOR

BUREAU OF LAND MANAGEMENT

FORM APPROVED OMB NO. 1004-0114

Expires: October 31, 2016

BLM RECORDATION SERIAL NUMBER

MAINTENANCE FEE WAIVER CERTIFICATION

SEE INSTRUCTIONS ON PAGE 2

	This smal	l miner waiver	is filed for the asses	ssment year beginnir	ig on September 1	ı, <u>2014 </u>	and ending on September	_{1,} 2015
--	-----------	----------------	------------------------	----------------------	-------------------	--	-------------------------	--------------------

2. The undersigned and all related parties owned ten or fewer mining claims, mill, or tunnel sites located and maintained on Federal lands in the United States of America on September 1, 2014

The undersigned have performed the assessment work required by law for each mining claim listed prior to filing this waiver and understand that by filing this form, the undersigned must file an affidavit of assessment work with the Bureau of Land Management (BLM) by the December 30th following the filing of this waiver.

The undersigned understand that if the assessment work obligation has not yet come due under 30 U.S.C. 28 (for those claims in their first assessment year only), a notice of intent to hold reciting this condition must be recorded by the December 30th following the filing of this waiver.

The undersigned understand that mill and tunnel sites may also be listed on this waiver and be waived from payment of the maintenance fee, and that a notice of intent to hold for these sites is required to be filed with the BLM by the December 30th following the filing of this waiver.

The undersigned understand and acknowledge that pursuant to 43 U.S.C. 1212 and 18 U.S.C. 1001, the filing or recording of a false, fictitious, or fraudulent document with the BLM may result in a fine of up to \$250,000, a prison term not to exceed five years, or both.

The mining claims, mill or tunnel sites for which this waiver from payment of the maintenance fees is requested are:

CLAIM OR SITE NAME

- TT			
5.		5 L >	
6.			M
7.	*	The second secon	
0			
Z1 I		U	
9.		S S I	
10.	3	2 0	
The owner(s) (claimants) of the above mining claims and sites are:		w m	
The owner(s) (crannants) of the above mining craims and sites are:	0 .		
11:1 1 6	21/0		
Michael Sprunger (Owner's Name - Please Print)	Mulian C	nour	7/-
(Owner's Name - Please Print)	Oak City (Owner's	Ignature)	110
PO Box 369	Oak City	41	84649
(Owner's Mailing Address)	(City)	(State)	(Zip Code)
<i></i>			
Jandra Sprunger	Sandra Opru	Meles.	
(Owner's Name - Please Print)	(Øwner's S	Signature)	
10 Box 369 V	Orde City	115	134149
(Owner's Mailing Address)	(City)	(State)	(Zip Code)
Į.			
(Owner's Name - Please Print)	(Owner's S	Signature)	
(Owner's Mailing Address)	(City)	(State)	(Zip Code)
		(5)	(E.p code)
(Owner's Name - Please Print)	PNTERE (Owner's S	Signature)	
	AC 483		
(Owner's Mailing Address)	SEP (City)2014	(State)	(Zip Code)
(Continued on page 2) CHECKED SEP 2 2 2014			
(B	BY:		

The second secon			
(Owner's Name - Please Print)	(Owner's Signature)		
(Owner's Mailing Address)	(City)	(State)	(Zip Code)
(Owner's Name - Please Print)	(Owner's Signature)		
(Owner's Mailing Address)	(City)	(State)	(Zip Code)
(Owner's Name - Please Print)	(Owner's Signature)		
(Owner's Mailing Address)	(City)	(State)	(Zip Code)
(Owner's Name - Please Print)	(Owner's Stenature)		
(Owner's Mailing Address)	(City)	(State)	(Zip Code)
8 U.S.C. 1001 and 43 U.S.C. 1212 make it a crime for any person knowing also, fictitious or fraudulent statements or representations as to any matter v			Inited States a
This certification is made under the provisions of 43 U.S.C. § 1744 and 30	UCTIONS U.S.C. §28-28k and the regulations th	nereunder (43 CFR Par	3830).
The claimant(s) must fill in the dates in paragraph 1 for the beginning and the claimant(s) must fill in the date in paragraph 2 for the beginning of the All claim and site names and BLM serial numbers must be listed for the manufacture of the minimal strength of the mi	e assessment year for which this waive ining claims, mill sites, and tunnel site	r is sought.	
All owners of the mining claims, mill sites, and tunnel sites and their address This waiver form must be signed by all the claimants or their designated agent, signed by all of the claimants with proper address given, must be su	gent, in original form. If an agent is de	signated, a notarized d	esignation of

- 7. This form must be filed no later than September 1st for the upcoming assessment year in the BLM State Office where the mining claims or sites are recorded, or the waiver cannot be granted by the BLM. (Example: To obtain a waiver for the assessment year 2012, which begins on September 1, 2011, you must qualify for and file for a waiver no later than September 1, 2011, in the proper BLM State Office.)
- 8. For all mining claims which require assessment work, you must record an affidavit of labor on or before the December 30th immediately following the filing of this waiver. For all other mining claims or sites waived, you must record a notice of intent to hold on or before the December 30th immediately following the filing of this waiver.
- 9. Mill and tunnel sites may also be listed on this waiver and be waived from payment of the maintenance fee. A notice of intent to hold for these sites is required to be filed by the December 30th following the filing of this waiver.

FOR OFFICIAL USE ONLY

(Continued on page 3)

(Form 3830-2, page 2)



PROVO LT 846 28 JUL 2014 PM 2 L LOREVER USA

RECEIVE OPFICE

2014 JUL 30 P 2: 18

PHOEHIX. ARIZONA

Bureau of Land Management State Office One N Central Ave, Suite 800 Phoenix, AZ 85004-4427

2013-02623
Page 1 of 1
Requested By: Michael Sprunger
SHELLY D BAKER, RECORDER
OFFICIAL RECORDS OF LA PAZ COUNTY, AZ
05-28-2013 07:20 AM Recording Fee \$15.00

Michael & Sandra Sprunger PO Box 369 Oak City, UT 84649-0369

State of Utah 300 PROOF of LABOR
State of Utah SS PROOF of LABOR (for Assessment Year 12-13)
I, Sandra Sprunger, Geing first duly sworn
deposes and says that she has caused work
To be done on the Cholla Mining Claim,
BLM 396377 , Book-Page 2009-00674,
La Paz County, Arizona and caused
labor to be performed and improvements
made thereon as follows:days work
done Feb 4-6, 2013 consisting of handtool
diaging by 2 claimants and having a value
of \$ 450. About 15 cubic feet of earth
and rock were moved by claimants.
Sandra Sprunger
Subscribed and sworn to before me this 20
Subscribed and sworn to before me this 20 day of May ,2013. Stan
(Notary Public)
STEVEN LARSEN Notary Public State of Litah Residing at Delfa, UT
State of Utah My Commission Expires July 08, 2013 Commission #579458
Commission #5/9458
My Commission Expires 07/08/00/3
MV COMMISSION EXPIRES 9//08/2013

NO. OF CLAIMS

** BLM-ASO**

AMOUNT RECEIPT NO.

INIT.



BLM AZ 5 TO SPECE

PROVOUNTRAK

02 DEC 2013 PM 1 T

2013 DEC -5 PM 2: 33

Arizona State Office

I North Central Avenue, Suite 800

Phoenix, AZ 85004

United States Department of the Interior Bureau of Land Management

Receipt

LANDS/RECREATION & PLANNING ONE N CENTRAL AVE PHOENIX, AZ 85004 -2203 Phone: 602-417-9200

No:

2925405

Transaction #: 3012645

Date of Transaction: 12/06/2013

CUSTOMER:

MICHAEL SPRUNGER

PO BOX 369

OAK CITY,UT 84649-0369 US

LINE #	QTY	DESCRIPTION	REMARKS	UNIT PRICE	TOTAL
1	1.00	LOCATABLE MINERALS / MINING CLAIMS- NOT NEW-UNADJUD,ONE AUTH NO. ONLY / MINING CLAIM MONEY RECEIVED CASES: AMC396377/\$10.00	POL (1) 2013	- n/a -	10.00
			TOTA	AL:	\$10.00

PAYMENT INFORMATION					
1	AMOUNT:	10.00 POSTMARKED: 12/02/2013			
	TYPE:	CHECK	RECEIVED:	12/05/2013	
	CHECK NO:	NO: 7146			
	NAME:	SPRUNGER, MICHAEL PO BOX 369 OAK CITY UT 84649-0369 US			

REMARKS	

This receipt was generated by the automated BLM Collections and Billing System and is a paper representation of a portion of the official electronic record contained therein.

Form 3830-2 (November 2010)

DEPARTMENT OF THE INTERIOR BUREAU OF LAND MANAGEMENT

MAINTENANCE FEE WAIVER CERTIFICATION



FORM APPROVED OMB NO. 1004-0114 Expires: August 31, 2013

AMC 396377

BLM RECORDATION SERIAL NUMBER

SEE INSTRUCTIONS ON PAGE 2

	/
2	PB

This small miner waiver is filed for the assessment year beginning on September 1, 2013 and ending on September 1, 2014

- The undersigned and all related parties owned ten or fewer mining claims, mill, or tunnel sites located and maintained on Federal lands in the United States
 of America on September 1, 2013
- 3. The undersigned have performed the assessment work required by law for each mining claim listed prior to filing this waiver and understand that by filing this form, the undersigned must file an affidavit of assessment work with the Bureau of Land Management (BLM) by the December 30th following the filing of this waiver.
- 4. The undersigned understand that if the assessment work obligation has not yet come due under 30 U.S.C. 28 (for those claims in their first assessment year only), a notice of intent to hold reciting this condition must be recorded by the December 30th following the filing of this waiver.
- 5. The undersigned understand that mill and tunnel sites may also be listed on this waiver and be waived from payment of the maintenance fee, and that a notice of intent to hold for these sites is required to be filed with the BLM by the December 30th following the filing of this waiver.
- The undersigned understand and acknowledge that pursuant to 43 U.S.C. 1212 and 18 U.S.C. 1001, the filing or recording of a false, fictitious, or fraudulent document with the BLM may result in a fine of up to \$250,000, a prison term not to exceed five years, or both.
- 7. The mining claims, mill or tunnel sites for which this waiver from payment of the maintenance fees is requested are:

CLAIM OR SITE NAME

Cholla	390	6377
		후 를 끌
		<u> </u>
·		₩ 3
• The Market Committee of the Committee	The second secon	2
0.		and Harris Harris
he owner(s) (claimants) of the above mining claims and sites a	ire:	(896) (28,600)
Michael Sprunger (Owner's Name - Please Print) PD Box 369 (Owner's Mailing Address) Sandra Sprunger (Owner's Name - Please Print) PD (Owner's Name - Please Print)	Oak City (City) Sandra S	Owner & Signature)
10 Box 369	Cak City	UT 84649
(Owner's Mailing Address)	(City)	(State) (Zip Code)
(Owner's Name - Please Print)		Owner's Signature)
(Owner's Mailing Address)	(City)	(State) (Zip Code)
	in contains function or consistent and the contains of the con	Treatment of the first of the second of the
(Owner's Name - Please Print)		Owner's Signature)
(Owner's Mailing Address)	NTER (dip)	(State) (Zip Code)
Continued on page 2)	eco 1 2 2 013	
	0L1 12 200	
	· KF	

Mr. Mike Sprunger PO Box 369 Oak City, UT 84649

RECEIVED
BLM AZ STATE OFFICE
2013 JUN 24 AM II: 37
PHOENIX, ARIZONA

PROMO UT 845 20 MIN 2013 PM 11




Bureau of Land Mgmt AZ State Office One N. Central Ave., Suite 800 Phoenix, AZ 85004-4427

Mr. Mike Sprunger PO Box 369 Oak City, UT 84649

PROVO UT 845

20 AW 2013 PM 11



NLM AZ STATE OFFICE
OIB JUN 24 AM II: 37
PHOENIX, ARIZONA

Bureau of Land Mgmt AZ State Office One N. Central Ave., Suite 800 Phoenix, AZ 85004-4427

8500484427 """"


Pose 1 of 1
Requested By: Sandra Sprunger
SHELLY D BAKER, RECORDER
OFFICIAL RECORDS OF LA PAZ COUNTY, AZ
06-25-2012 02:33 PM Recording Fee \$15.00

Michael & Sandra Sprunger PO Box 369 Oak City, UT 84649-0369

State of Utah) or PROPE CIARDO
State of Utah SS PROOF of LABOR County of Millard SS (for Assessment Year 11-12)
I, Sandra Sprunger (aire C.
I, Sandra Sprunger, being first duly sworn deposes and says that she has caused work to be done on the Cholla Minimal
BLM = 396377 Book Poor # 2000 Claim_,
TO DEITOFINE AND A MARCHINA AND AND AND AND AND AND AND AND AND A
done Jan 28-30 , 2012 consisting of handtool
of \$ 450. About 15 audio Continuo a value
THE PROPERTY OF THE PROPERTY O
of \$ 450. About 15 cubic feet of earth
and rock were moved by claimants.
and rock were moved by claimants. Sandra Springer
Subscribed and summer to be larger
Subscribed and sworn to before me this 18
Subscribed and sworn to before me this 18 Notary Public)
Subscribed and sworn to before me this 18 Steven Larsen Notary Public State of Utan Residing at Delly up 18
Subscribed and sworn to before me this 18 Steven Larsen Notary Public State of Utah My Commission Expires July 08, 2013 Commission #579458 Residing at Delle UT
Subscribed and sworn to before me this 18 Steven Larsen Notary Public State of Utah My Commission #579458 Sandra Springer Residing at Delle UT Residence Residing at Delle UT Residence Commission #579458
Subscribed and sworn to before me this 18 Sandra Sprumer Subscribed and sworn to before me this 18 day of Twe , 2012 Shim (Notary Public) Steven Larsen Notary Public State of Utan My Commission Expires 114 08, 2013 Commission #579458
Subscribed and sworn to before me this 18 Steven Larsen Notary Public State of Utah My Commission #579458 Sandra Springer Residing at Delle UT Residence Residing at Delle UT Residence Commission #579458

Mr. Mike Sprunger
PO Box 369
Oak City, UT 84649

IN AZ STATE OFFICI IIZ OCT 15 P 12: 12 HOENIX, ARIZONA PROVOLET 846 12 OCT 2012 PM 1 T



WILLIAM H. JOHNSON

Bureau of Land Management Arizona State Office One N Central Ave, Suite 800 Phoenix, AZ 85004-4427 Mr. Mike Sprunger
PO Box 369
Oak City, UT 84649

BLM AZ STATE OFFICE

2012 OCT 15 P (2: 12)

PHOENIX, ARIZONA

PROVOUT 846



WILLIAM H. JOHNSON

Bureau of Land Management Arizona State Office One N Central Ave, Suite 800 Phoenix, AZ 85004-4427

United States Department of the Interior Bureau of Land Management

Receipt

LANDS/RECREATION & PLANNING ONE N CENTRAL AVE PHOENIX, AZ 85004 -2203 Phone: 602-417-9200

No:

2673561

Transaction #: 2754816 Date of Transaction: 10/16/2012		ENTERED INTO COMPUTER
	CUSTOMER:	NOV 16 2012 (B
MICHAEL SPRUNGER PO BOX 369 OAK CITY,UT 84649-0369 US	•	

LINE #	QTY	DESCRIPTION	REMARKS	UNIT PRICE	TOTAL
1	1.00		POL (1) 2012	- n/a -	10.00
				L:	\$10.00

,	PAYMENT INFORMATION					
1	AMOUNT:	[10.00] POSTMARKED: 10/12/2012				
	TYPE:	CHECK	RECEIVED:	10/16/2012		
	CHECK NO:	7070				
	NAME:	SPRUNGER, MICHAEL PO BOX 369				
,	a-	OAK CITY UT 84649-0369 US				

REMARKS

This receipt was generated by the automated BLM Collections and Billing System and is a paper representation of a portion of the official electronic record contained therein.

Form 3830-2 (November 2010)

DEPARTMENT OF THE INTERIOR BUREAU OF LAND MANAGEMENT

FORM APPROVED

OMB NO. 1004-0114 Expires: August 31, 2013

AMC 39637

MAINTENANCE FEE WAIVER CERTIFICATION

SEE INSTRUCTIONS ON PAGE 2

This small miner waiver is filed for the assessment year beginning on September 1, 2012 and ending on September 1, 2013

The undersigned and all related parties owned ten or fewer mining claims, mill, or tunnel sites located and maintained on Federal lands in the United States
of America on September 1, 2012

3. The undersigned have performed the assessment work required by law for each mining claim listed prior to filing this waiver and understand that by filing this form, the undersigned must file an affidavit of assessment work with the Bureau of Land Management (BLM) by the December 30th following the filing of this waiver.

4. The undersigned understand that if the assessment work obligation has not yet come due under 30 U.S.C. 28 (for those claims in their first assessment year only), a notice of intent to hold reciting this condition must be recorded by the December 30th following the filing of this waiver.

5. The undersigned understand that mill and tunnel sites may also be listed on this waiver and be waived from payment of the maintenance fee, and that a notice of intent to hold for these sites is required to be filed with the BLM by the December 30th following the filing of this waiver

6. The undersigned understand and acknowledge that pursuant to 43 U.S.C. 1212 and 18 U.S.C. 1001, the filling or recording of a false, fictitious, or fraudulent document with the BLM may result in a fine of up to \$250,000, a prison term not to exceed five years, or both.

7. The mining claims, mill or tunnel sites for which this waiver from payment of the maintenance fees is requested are:

CLAIM OR SITE NAME	BLM REC	ORDATION SERIA	AL NUMBER
· Cholla	1 39637		
2.			
3.			
4.		co	
5.		M AZ STATE MIZ JUL 25 P	
6.	<u> </u>	A E B	70
7.		× 5 0	EC
8.		5 OJ >	
Oceanor a post time and another	⟨⟨ (c)	D T	B
10.		70 2:	
Michael Sprunger (Owner's Name - Please Print) Box 369 (Owner's Mailing Address) Sandra Sprunger (Owner's Name - Please Print)	Sandra Saru	's Signature) (State) (State)	B464) (Zip Code)
PO Box 369	Oak City	UT	24/49
(Owner's Mailing Address)	(City)	(State)	(Zip Code)
(Owner's Name - Please Print)	(Owner	's Signature)	
(Owner's Mailing Address)	(City)	(State)	(Zip Code)
(Owner's Name - Please Print)	(Owner	's Signature)	Objection of the second of the
(Owner's Mailing Address)	(City)	(State)	(Zip Code)
Carlonda	2/10/2012/8	(State)	(Zip Code)



PROVOLITERS

Hartelettanianianianianianianianianianiani

Bureau of Land Management
Arizona State Office
One North Central Avenue, Suite 800700
Phoenix, AZ 85004-4427



AL WY SEQUENCES

Bureau of Land Management X. ARISTATE OF PHOENIX. ARISTATE OF THE ARISTATE OF ARISTATE OF STATE OF THE STATE

8500484427

Historial Handlands Indiana III and Handland Handland

Post OSCOI Post 1 1 Requested By: MICHAEL SPRUNGER SHELLY D BAKER, RECORDER OFFICIAL RECORDS OF LA PAZ COUNTY, AZ 08-16-2011 03:41 PM Recording Fee \$19.00

Michael & Sandra Sprunger PO Box 369 Oak City, UT 84649-0369

AMC 396377

· · · · · ·	
State of Utah 355 PROOF of LABOR	?
County of Millard SS (for Assessment Year.	
I, Sandra Sprunger, Geing first duly swo	מיו
deposes and says that she has caused w	ork
To be done on the Cholla Mining Cla	im
BLM = 396377 , Book-Page = 2009-0067	14
La Paz County, Arizona and coused)
labor to be performed and improvement	te
made thereon as follows: 6 days we	(3
dane Jan 30-Fels 6 2011 constitute A las	ork
done Jan 30-Feb 6, 2011 consisting of handt	001
of \$ 1,200. About 20 cubic feet of ear	alue
and rock were moved by claimants.	-110
* Sandra Sprunger	THE REPORT OF THE PARTY OF THE
Subscribed and sworn to before me this day of August, 2011.	
(N. L P. 11:	1
STEVEN LARSEN (Notary Public	. /
Notary Public State of Utah My Commission Expires July 08, 2013 Residing at Delta, UT	The late in constitution of the constitution o
Commission #579458	2 3
	SEP ZER
My Commission Expires 07/08/2013	27
	> 59
RIZON/	0:FIC
	35 E
Con V tales has been been to be a second	

ENTERED INTO COMPUTER

11/17/11 AT

United States Department of the Interior Bureau of Land Management

LANDS/RECREATION & PLANNING ONE N CENTRAL AVE PHOENIX, AZ 85004 -2203

Phone: 602-417-9200

OAK CITY,UT 84649-0369 US

Receipt

No:

2440546

Transaction #: 2516253
Date of Transaction: 10/25/2011

CUSTOMER:

MICHAEL SPRUNGER
PO BOX 369

LINE #	QTY	DESCRIPTION	REMARKS	UNIT PRICE	TOTAL
1	1.00	LOCATABLE MINERALS / MINING CLAIMS-NOT NEW-UNADJUD,ONE AUTH NO. ONLY / MINING CLAIM MONEY RECEIVED CASES: AMC396377/\$10.00	POL-1	- n/a -	10.00
			ТОТА	L:	\$10.00

		PAYMENT INFORMATION	1	
1	AMOUNT:	10.00	POSTMARKED:	N/A
	TYPE:	CHECK	RECEIVED:	09/27/2011
	CHECK NO:	6977		
	NAME:	SPRUNGER, MICHAEL PO BOX 369 OAK CITY UT 84649-0369 US		

·	REMARKS	
REPLACES RECEIPT-170583.		

This receipt was generated by the automated BLM Collections and Billing System and is a paper representation of a portion of the official electronic record contained therein.

Mr. Mike R. Sprunger P.O. Box 369 Oak City, UT 84649

PROVO UT 846 23 SEP 2011 PM 1 T



Bureau of Land Management Arizona State Office One N Central Ave, Suite 800 Phoenix, AZ 85004-4427

8500454427

Form 3830-2 (November 2010)

LD STATES DEPARTMENT OF THE INTERIOR BUREAU OF LAND MANAGEMENT

MAINTENANCE FEE WAIVER CERTIFICATION



Amc 396377 FORM APPROVED

BLM RECORDATION SERIAL NUMBER

OMB NO. 1004-0114

Expires: August 31, 2013

SEE INSTRUCTIONS ON PAGE 2

-	
1.	This small miner waiver is filed for the assessment year beginning on September 1. 2011 and ending on September 1. 2012
2	The undersigned and all related parties owned ten or fewer mining claims, mill, or tunnel sites located and maintained on Federal lands in the United States
	of America on September 1, 2011
3	The undersigned have performed the assessment work required by law for each mining claim listed prior to filing this waiver and understand that by filing this form,
· .	and Management (Pl M) by the December 30th following the filing of this waiver.

the undersigned must file an affidavit of assessment work with the Bureau of Land Management The undersigned understand that if the assessment work obligation has not yet come due under 30 U.S.C. 28 (for those claims in their first assessment year only),

a notice of intent to hold reciting this condition must be recorded by the December 30th following the filing of this waiver.

The undersigned understand that mill and tunnel sites may also be listed on this waiver and be waived from payment of the maintenance fee, and that a notice of intent to hold for these sites is required to be filed with the BLM by the December 30th following the filing of this waiver.

The undersigned understand and acknowledge that pursuant to 43 U.S.C. 1212 and 18 U.S.C. 1001, the filing or recording of a false, fictitious, or fraudulent document with the BLM may result in a fine of up to \$250,000, a prison term not to exceed five years, or both.

7. The mining claims, mill or tunnel sites for which this waiver from payment of the maintenance fees is requested are:

CLAIM OR SITE NAME

· Cholla	3963//	
		. 2
		C Do
,		and the same of th
		表 市 州新
	(glades.	
).		7 07
(Ont)		(80.8) (30.8)
The owner(s) (claimants) of the above mining claims and sites are:		
	1 (1)	z (e Mocerno)
Michael Sprunger (Owner's Name-Please Print) Po Box 369	Michael S	minar -
(Owner's Name - Please Print)	(Owher)	s Signature)
Po Box 3/9	Dak City	INT 84649
(Owner's Mailing Address)	(City)	(State) (Zip Code)
Sandra Sarumaar	Sandra Son	Mon ON /
Sandra Sprunger (Owner's Name Please Print)	Owner	s Signature)
Po Box 369	Sandra Sprei Oak City	UT 84649
(Owner's Mailing Address)	(City)	(State) (Zip Code)
(Owner's Name - Please Print)	(Owner	's Signature)
(Owner's Mailing Address)	(City)	(State) (Zip Code)
1	1	TATE OF THE CONTRACT OF THE CO
(Owner's Name - Please Print)	(Owner)	's Signature)
(Cumpain Mailing Address)	(City)	(Ctota) (7in Code)
(Owner's Mailing Address) (Continued on page 2)	(City)	(State) (Zip Code)

Michael & Sandra Sprunger PO Box 369 Oak City, UT 84649-0369

AN AZ STATE OFFICE 2011 JUL 11 P 12: 50

USA FOREVER

Bureau of Land Management Arizona State Office One North Central Avenue, Suite 800 Phoenix, AZ 85004-4427

Page 1 of
Requested FICHAEL SPRUNGER
SHELLY D BHILL, RECORDER
OFFICIAL RECORDS OF LA PAZ COUNTY, AZ
06-21-2010 02:37 PM Recordins Fee \$19.00

Michael & Sandra Sprunger PO Box 369 Oak City, UT 84649-0369

AMC 396377

State of Utah 355 PROOF of LABOR
State of Utah SS PROOF of LABOR (for Assessment Year 09-10)
I, Sondra Sprunger, Geing first duly sworn
deposes and says that she has caused work
to be done on the <u>Cholla</u> Mining Claim_,
BLM = 396377 , Book-Page = 2009-00674 ,
La Taz County, Arizona and caused
labor to be performed and improvements made thereon as follows: _I_days work
done Jan 23-29 , 2010 consisting of Handtool
diagina by 2 claimante and basing a salue
and having a varie
of \$1,400. About 15 cubic feet of earth
and rock were moved by claimants.
of #1,400. About 15 cubic feet of earth
and rock were moved by claimants. * Sandra Sprunger
and rock were moved by claimants. * Sandra Sprunger
of # 1,400. About 15 cubic teet of earth and rock were moved by claimants. * Sandra downger Subscribed and sworn to before me this 4 day of June ,2010. Hawa Mudubon
Subscribed and sworn to before me this 4 day of June ,2010 have Mullich (Notary Public) Residing at 205 U. Main
Subscribed and sworn to before me this 4 day of June, 2010 hawa Mulalingen (Notary Public)

** BLM-ASO**

Fµ:11 A SI VON 010S

BLM AZ STATE OFFICE

United States Department of the Interior Bureau of Land Wanagement

LANDS/RECREATION & PLANNING ONE N CENTRAL AVE PHOENIX, AZ 85004 -2203 Phone: Receipt

No:

2245231

Transaction #: 2316171
Date of Transaction: 11/12/2010

CUSTOMER:

SANDRA SPRUNGER
PO BOX 369
OAK CITY,UT 84649-0369 US

LINE #	QTY	DESCRIPTION	REMARKS	UNIT PRICE	TOTAL
1	1.00	LOCATABLE MINERALS / MINING CLAIMS-NOT NEW- UNADJUD,ONE AUTH NO. ONLY / MINING CLAIM MONEY RECEIVED CASES: AMC396377/\$10.00	POL 2010/1	- n/a -	10.00
			TOTA	L:	\$10.00

		PAYMENT INFORMATION		
1	AMOUNT:	10.00	POSTMARKED:	N/A
	TYPE:	CHECK	RECEIVED:	11/12/2010
	CHECK NO:	6898		
	II .	SPRUNGER, SANDRA PO BOX 369 OAK CITY UT 84649-0369 US		

•	REMARKS	
	KENI KKS	
1		

This receipt was generated by the automated BLM Collections and Billing System and is a paper representation of a portion of the official electronic record contained therein.

Form 3830-2 (November 2007)

ontinued on page 2)

UNITLU JTATES DEPARTMENT OF THE INTERIOR BUREAU OF LAND MANAGEMENT

PM ADDROVED

FORM APPROVED OMB NO. 1004-0114

MAINTENANCE FEE WAIVER CERTIFICATION

SEE INSTRUCTIONS ON PAGE 2	Amc 396377
United States of America on September 1, 2010 3. The undersigned have performed the assessment work required by law for each mining claims, filing this form; an affidavit of assessment work must be recorded by the December 30th 18. The undersigned understand that if the assessment work obligation has not yet come due us assessment year only); a notice of intent to hold reciting this condition must be recorded by The undersigned understand that mill and tunnel sites may also be listed upon this waiver that a notice of intent to hold for these sites is required to be recorded by the December 30. The undersigned understand and acknowledge that pursuant to 43 U.S.C. 1212 and 18 U.S fraudulent document with the Bureau of Land Management may result in a fine of up to \$2. The mining claims, mill or tunnel sites for which this waiver from payment of the mainten	sites located and maintained on Federal lands in the aim listed prior to filing this waver and understand that by following the filing of this waiver. Inder 30 U.S.C. 28 (for those claims in their first by the December 30th following the filing of this waiver. Inder 30 U.S.C. 1001 this waiver and be waived from payment of the maintenance fee; and the immediately following the filing of this waiver. Index 1001; the filing or recording of a false, fictitious, or 250,000, a prison term not to exceed five years, or both. Index 1001 and 1
CLAIM OR SITE NAME	BLM RECORDATION SERIAL NUMBER
Cholla	396377
This small miner waiver is filed for the assessment year beginning at noon on September 1, 2010 and ending at noon on September 1, 2011 The undersigned and all related parties owned ten or fewer mining claims, mill, or tunnel sites located and maintained on Federal lands in the United States of America on September 1, 2010 The undersigned have performed the assessment work required by law for each mining claim listed prior to filing this waiver and understand that by filing this form; an affidavit of assessment work must be recorded by the December 30 th following the filing of this waiver. The undersigned understand that if the assessment work obligation has not yet come due under 30 U.S.C. 28 (for those claims in their first assessment year only); a notice of intent to hold reciting this condition must be recorded by the December 30th following the filing of this waiver. The undersigned understand that mill and tunnel sites may also be listed upon this waiver and be waived from payment of the maintenance fee, and that a notice of intent to hold for these sites is required to be recorded by the December 30th immediately following the filing of this waiver. The undersigned understand and acknowledge that pursuant to 43 U.S.C. 1212 and 18 U.S.C. 1001; the filing or recording of a false, fictitious, or fraudulent document with the Bureau of Land Management may result in a fine of up to \$250,000, a prison term not to exceed five years, or both. The mining claims, mill or tunnel sites for which this waiver from payment of the maintenance fees is requested are: CLAIM OR SITE NAME BLM RECORDATION SERIAL NUMBER 396377	
10 Box 369 (Street or P.O. Box)	Owner's Signature
	0
(Owner's Name Please Print)	Springer (Outpotie Signature)
	V (Council's Signature)
Oak City UT 84649	M AZ S
(0)	D 0. DI
(Owner's Name - Please Print)	(Owner's Signature)
(Street or P.O. Box) ENTERED INT(2010 As
(City) (State) (Zip Code)	•

Amc 396377 July 23, 2010

Gentlemen: Please note our new correct address:

> Michael & Sandra Sprunger PO Box 369 Oak City, UT 84649-0369

BI.M AZ STATE OFFICE
2010 JUL 26 P 1:37
PHOENIX, ARIZONA

Michael Frenzer

ENTERED INTO COMPUTER

Updated Address
JUL 26 2010 PB

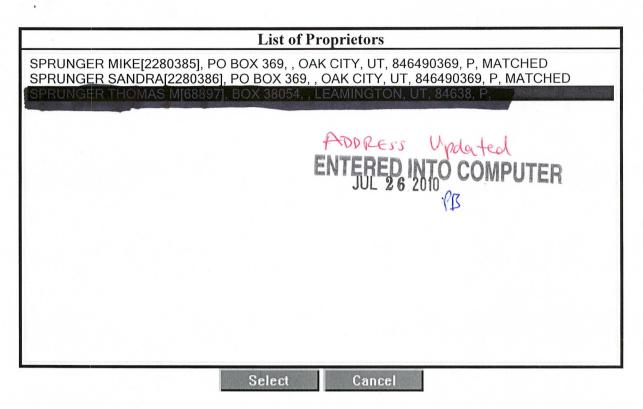
RECEIVED


ILM AZ STATE OFFICE

2010 JUL 25 P 1: 37

PHRFNIX, ARIZONA

Bureau of Land Management Arizona State Office One North Central Avenue, Suite 800 Phoenix, AZ B5004-4427





DEPARTMENT OF THE INTERIOR BUREAU OF LAND MANAGEMES MINING CLAIMS

Run Date/Time: 07/26/2010 05:13 PM

(LIVE) Serial Register Page

Page 1 of

01 05-10-1872;017STAT0091;30USC26,28,34

Case Type 384101: LODE CLAIM

Claim Name: CHOLLA

Commodity:

Line Nr Remarks

Case Disposition: ACTIVE

Serial Number AMC396377 Lead File Number AMC396377

Name & Ado	iress			Int Rel	% Interest
SPRUNGER	SANDRA	PO BOX 369	OAK CITY, UT 84649-0369	CLAIMANT	0.0000000
SPRUNGER	MIKE	PO BOX 369	OAK CITY, UT 84649-0369	CLAIMANT	0.000000
Mer Twp 1	Rng Sec	Quadrant	District/Field Office	County	
14 0100N	0160W 033	SE	LAKE HAVASU FIELD OFFICE	LA PAZ	
Act Date	Code	Action	Action Remarks	Receipt Numb	er
02/06/2009	403	LOCATION DATE			
03/26/2009	395	RECORDATION NOTICE RECD	1	1893349	
07/26/2010	483	SMALL MINER CERT FILED	2011		
07/23/2009	483	SMALL MINER CERT FILED	2010		
12/08/2009	481	NOTICE OF INTENT TO HOLD	2009	2051249	
03/26/2009	484	LOCATION YEAR / MAINTENANCE	E 2009	1893349	
02/04/2010	669	LAND STATUS CHECKED			
03/26/2009	501	ACCT ADV IN LEAD FILE	AMC396377;		
02/24/2009	404	COUNTY RECORDATION	200900674		

NO WARRANTY IS MADE BY BLM FOR USE OF THE DATA FOR PURPOSES NOT INTENDED BY BLM

DEPARTMENT OF THE INTERIOR BUREAU OF LAND MANAGEME MINING CLAIMS

Run Date/Time: 07/26/2010 05:01 PM

(LIVE) Serial Register Page

Page 1 of

Run Date/Time: 07/26/201	0 05:01 PM	(LIVE) Serial Register Page		T ago T of
01 05-10-1872;017STAT00 Case Type 384101: LOD		1	Serial No AMC39	
Claim Name: CHOLLA		+ Sa Addres	Lead File	e Number
Commodity: Case Disposition: ACTIVE		ORIOR to watering the 2011	AMC39	96377
Name & Address		& proces	Int Rel	% Interest
SPRUNGER SANDRA SPRUNGER MIKE	PO BOX 38054 PO BOX 38054	LEAMINGTON, UT 84638-0054 LEAMINGTON, UT 84638-0054	CLAIMANT CLAIMANT	0.000000C 0.000000C

DIRECTION THAT		AND COMMENCED BY COMMENT		
Mer Twp Rng Sec	Quadrant	District/Field Office	County	
14 0100N 0160W 033	SE	LAKE HAVASU FIELD OFFICE	LA PAZ	

403			
403	LOCATION DATE		
395	RECORDATION NOTICE RECD	1	1893349
483	SMALL MINER CERT FILED	2010	
481	NOTICE OF INTENT TO HOLD	2009	2051249
484	LOCATION YEAR / MAINTENANCE	2009	1893349
669	LAND STATUS CHECKED		
501	ACCT ADV IN LEAD FILE	AMC396377;	
404	COUNTY RECORDATION	200900674	
	483 481 484 669 501	483 SMALL MINER CERT FILED 481 NOTICE OF INTENT TO HOLD 484 LOCATION YEAR / MAINTENANCE 669 LAND STATUS CHECKED 501 ACCT ADV IN LEAD FILE	483 SMALL MINER CERT FILED 2010 481 NOTICE OF INTENT TO HOLD 2009 484 LOCATION YEAR / MAINTENANCE 2009 669 LAND STATUS CHECKED 501 ACCT ADV IN LEAD FILE AMC396377;

Line Nr Remarks

After recording return to:

Michael Sprunger
P.O. Box 369
Oak City, UT 84649

2009-03790
Puse 1 of 1
Requested 89: MICHAEL SPRUNGER
SHELLY D BAKER, RECORDER
OFFICIAL RECORDS OF LA PAZ COUNTY, AZ
10-09-2009 02:22 PM Recording Fee \$14.00

AMC 396377

NOTICE OF INTENTION TO HOLD

Michael Sprunger, claimant, P.O. Box 369 Oak City, UT 84649 intends to hold the following claim: Cholla BLM #396377

(This Notice of Intention to Hold is filed in lieu of the proof of labor for annual assessment year ending Sept 1, 2009 because assessment work is not required in the assessment year the claim was located. This claim was located in Feb, 2009.)

Oct 3, 2009

Michael Sprunger

ARIZONA

288

#205/249



United States Department of the Interior Bureau of Land Management

BUSINESS & SUPPORT SVCS DIV ONE N CENTRAL AVE SUITE 800 PHOENIX, AZ 85004 -4427 Receipt

No:

2051249

Phone: (602) 417-9200

Transaction #: 2117086 Date of Transaction: 12/10/2009

CUSTOMER: MICHAEL SPRUNGER

PO BOX 369

OAK CITY,UT 84649-0369 US

LINE #	QTY		REMARKS	UNIT PRICE	TOTAL
1	1.00	LOCATABLE MINERALS / MINING CLAIMS- NOT NEW-UNADJUD,ONE AUTH NO. ONLY / MINING CLAIM MONEY RECEIVED CASES: AMC396377/\$10.00	NOI(1)	- n/a -	10.00
			TOTA	L:	\$10.00

	1	PAYMENT INFORMATION		
1	AMOUNT:	10.00	POSTMARKED:	12/03/2009
	TYPE:	CHECK	RECEIVED:	
	CHECK NO:	6815		12/00/2009
		SPRUNGER, MICHAEL PO BOX 369 OAK CITY UT 84649-0369 US		

REMARKS	

This receipt was generated by the automated BLM Collections and Billing System and is a paper representation of a portion of the official electronic record contained therein.

Form 3830-2 (November 2007)

ED STATES DEPARTMENT OF THE INTERIOR BUREAU OF LAND MANAGEMENT



FORM APPROVED OMB NO. 1004-0114 Expires: February 28, 2010

SEE INSTRUCTIONS ON PAGE 2

1.	This small	miner wair	ver is filed f	for the assessmen	it year begi	nning at noon	on September 1	,2009	and ending at noon	on September 1,	2010
_	cm1 · 1		11 1 1	. 1 .	C		111 / 1		1 1 1 1 1	T 1 11 1 '	.1

2. The undersigned and all related parties owned ten or fewer mining claims, mill, or tunnel sites located and maintained on Federal lands in the United States of America on September 1, 2009

3. The undersigned have performed the assessment work required by law for each mining claim listed prior to filing this waver and understand that by filing this form; an affidavit of assessment work must be recorded by the December 30th following the filing of this waiver.

4. The undersigned understand that if the assessment work obligation has not yet come due under 30 U.S.C. 28 (for those claims in their first assessment year only); a notice of intent to hold reciting this condition must be recorded by the December 30th following the filing of this waiver.

5. The undersigned understand that mill and tunnel sites may also be listed upon this waiver and be waived from payment of the maintenance fee; and

that a notice of intent to hold for these sites is required to be recorded by the December 30th immediately following the filing of this waiver. 6. The undersigned understand and acknowledge that pursuant to 43 U.S.C. 1212 and 18 U.S.C. 1001; the filing or recording of a false, fictitious, or fraudulent document with the Bureau of Land Management may result in a fine of up to \$250,000, a prison term not to exceed five years, or both. 7. The mining claims, mill or tunnel sites for which this waiver from payment of the maintenance fees is requested are: CLAIM OR SITE NAME BLM RECORDATION SERIAL NUMBER 1. 3. 4. 5. 8. 10. The owner(s) (claimants) of the above mining claims and sites are: (Owner's Signature) (Owner's Signature) (Owner's Name - Please Print) (Street or P.O. Box)

(City)

(State)

(Zip Code)

(Owner's Name - Please Print)	(Ow	ner's Signature)		
(Street or P.O. Box)	(City)	(State)	(Zip Code	
(Owner's Name - Please Print)	(Owi	ner's Signature)		
	en e			
(Street or P.O. Box)	(City)	(State)	(Zip Code)	
	. <u></u>			
(Owner's Name - Please Print)	(Owr	ner's Signature)		
(Street or P.O. Box)	(City)	(State)	(Zip Code)	
		. <u> </u>	API - PER - PER - RES - RES - RES	
(Owner's Name - Please Print)	(Own	er's Signature)		
(Street or P.O. Box)	(City)	(State)	(Zip Code)	

agency of the United States any false, fictitious or fraudulent statements or representations as to any matter within its jurisdiction.

INSTRUCTIONS

- 1. This certification is made under the provisions of §1744 of Title 43 and § 28-28k of Title 30 of the United States Code; and the regulations thereunder (43 CFR Part 3830).
- 2. The claimant(s) must fill in the dates in paragraph 1 for the beginning and ending of the assessment year for which this waiver is sought.
- 3. The claimant(s) must fill in the date in paragraph 2 for the beginning of the assessment year for which this waiver is sought.
- 4. All claim and site names and Bureau of Land Management (BLM) serial numbers must be listed for the mining claims, mill sites, and tunnel sites for which the waiver is sought.
- 5. All owners of the mining claims, mill sites, and tunnel sites and their addresses must be given.
- 6. This waiver form must be signed by all the claimants or their designated agent, in original form. If an agent is designated, a notarized designation of agent, signed by all of the claimants with proper address given, must be submitted with this waiver.
- 7. This form must be filed no later than September 1st for the upcoming assessment year in the BLM State Office where the mining claims or sites are recorded, or the waiver cannot be granted by the BLM. (Example: to obtain a waiver for the assessment year 2000, which begins at noon on September 1, 1999, you must qualify for and file for a waiver no later than September 1, 1999, in the proper BLM State Office).
- 8. For all mining claims which require assessment work, you must record an affidavit of labor on or before the December 30th immediately following the filing of this waiver. For all other mining claims or sites waived, you must record a notice of intent to hold on or before the December 30th immediately following the filing of this waiver.
- 9. Mill and tunnel sites may also be listed upon this waiver and be waived from payment of the maintenance fee. A notice of intent to hold for these sites is required to be filed by the December 30th following the filing of this waiver.

FOR OFFICIAL USE ONLY

NOTICE!!

These documents have been scanned!

Do not place un-scanned documents beneath this notice!

Do not remove this notice from this file!

GPO Jacket No. 560-102 Print Order 61540 Rise Business Services, LLC Job=AZ15 5/22/2019



Box Number= AZ15076



Claim Begin-End: AMC396377-AMC396377

5 Miscellaneous



NO DOCUMENTS FOUND

NO DOCUMENTS FOUND NO DOCUMENTS FOUND

NOTICE!!

These documents have been scanned!

Do not place un-scanned documents beneath this notice!

Do not remove this notice from this file!

GPO Jacket No. 560-102 Print Order 61540 Rise Business Services, LLC Job=AZ15 5/22/2019



Box Number= AZ15076



Claim Begin-End: AMC396377-AMC396377

6 Location Notices-Amendments and Supporting Documents

MINING CLAIM STATUS R	EPORT	MTP CHECKED BY
DATA ENTRY		GEO CHECKED BY
LEAD SERIAL NO. AMC	39.6377 thro	JGH AMC
#PLACER #ASSOCIATION PL #MILL SITE #TUNNEL SITE	OTHER FEES	15 = \$ /5.00
		ELY FILED: YES [V NO[]
LEGAL DESCRIPTION: T_T_T_T_		33
BLM[] FOREST SERVIC	E[]SUB	BJ TO PL 359: YES[] NO[]
WILDERNESS AREA: N	O[] YES[]	
SPLIT ESTATE: SX [] P PROPER NOTICE FILED IF	X[] SRHA[] OTH LOCATED ON SRHA LA	ER[] N/A[] ANDS-YES[]NO[]N/A[]
RECONVEYED MINERALS FROM 1944 TO 1993. OPEN	ON BLM LANDS REQU TO ENTRY ON:	IRE OPENING ORDERSN/A []
COMMENTS/STATUS: VOWITHDRAWN LANDS []	OID [] PARTIALLY VO	OID[] PVT MINERALS[]
Claimant acknowledges that povoidable.	ortions of the following cla	im(s) site(s) may be void or
	Signature of claimar	nt
FINAL .	and the same of th	DATE 2/4/2010

Michael Sprunger P.O. Box 38054 Leamington, utah 84638

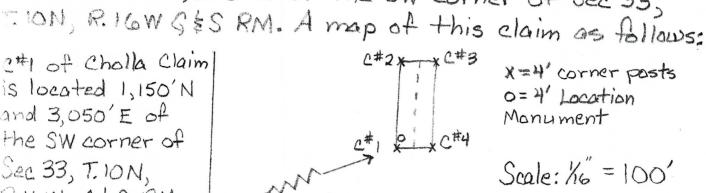
Page 1 Requested By: MICHAEL SPRUNGER SHELLY D BAKER, RECORDER OFFICIAL RECORDS OF LA PAZ COUNTY, AZ 02-24-2009 03:27 PM Recording Fee \$14.00



Location Notice (Lode)

(Dated and Posted on the ground Feb 6, 2009 Notice is hereby given that the Cholla lode miningoclaim is located by Mike & Sandra Sprunger, Box 380545 Learnington, UT 84638. This claim is 1,500'x 600' with a North lengthwise course and is situated in the SEX of Sec 33, T. ION, R. IOW, S&S RM in the Seneca Mining District, La Paz Co., AZ. From this location monument. this claim runs 1,490' north along said course to the north endline and 10' south along soid course to the south endline. This location notice is posted within the boundaries of the claim 10' from the SW corner #1. The SW corner #1 of this claim is approximately 1,150'N and 3,050' E of the SW corner of Sec 33,

C#1 of Cholla Claim is located 1,150'N and 3,050'E of the SW corner of Sec 33, T. 10N, R.16W, S&S RM



X=4' corner posts 0=4 Location Monument

Scale: 1/6 = 100'

Signed: White Sprunger / Sandra Sprunger (locaters)/Date

DEPARTMENT OF INTERIOR BUREAU OF LAND MANAGEMENT

RUN DATE:

05/05/2009 Page 1 of 1

Input Parameters for Geographic Report with Land

System Id = CR

Admin State = AZ

Geo State =

Casetype Begins With

Case Disp Txt = AUTHORIZED

Mer Twp Rng =

Section =

Mtrs = 14 0100N 0160W 033

Commodity =

Commodity Txt =

Pending Org =

Pend Org Decode =

Total Rows Returned:

Λ

TOWNSHIP IO NORTH RANGE 16 WEST OF THE GILA AND SALT RIVER MERIDIAN, ARIZONA

STATUS OF PUBLIC DOMAIN LAND AND MINERAL TITLES

2		LA PAZ		217-A lecon		STATUS OF PUBLIC DOMAIN LAND AND MINERAL TITLES
			VD R	Only) AZ-91-003 A		Lot. 34°14' 49"N Long. 113° 52' 44"W
MS 2675 523623	1 38.11	02-81-0002 D/C DG	02-81-0002 D/C	<u> </u>	PHX 083623 VD Recon	INDEX TO SEGREGATED TRACTS
546585 D/C 5 17.03	5	4	3 A 23217-A WD Recon (Mn Dnly)	2		A 2227-A VD Recon (Min Dnly) TRACT NO T R SEC SUBDIVISION
6 38.42			(Min Dnly) PHX 083623 VD Recon	A 20349-A Deed Recon All Min	. PHX 083623 VD Recon	
5-0094 1 38.49						
3 38.54	8	9	10	11 A 23217-A WD Recon (Min Daly)	12	FOR OPDERS EFFECTING DISPOSAL OR USE OF UNIDENTIFIED LANDS WITHDRAWN FOR CLASSIFICATION, MINERALS, WATER AND/OR THER PUBLIC PURPOSES, REFER TO DISPOSAL OF MISCELARAGUS DOCUMENTS.
4 38.57				PHX 083623 VD Recon		DIST. NO. 5 GRAZING DIST. NO. 2
	4 40.91 13 40.96 2 41.01 11 41.06	4 40.99 3 40.82 2 40.65 1 40.48	4 40.36 3 40.30 2 40.22 1 40.15	40.17 2 40.20 1 40.23	4 40.19 3 40.10 2 40.01 1 39.92	MDS 417 NV
5 38.70 LB	17	16	15	14	13	
7 38.96		PHX 077375 SX Valver All Min PHX 077371 SX Valver All Min				
1 38.93		PHX 077477 SX Waiver All Min				
3 39.04	20	21	22	23	24	
4 39.09						
1 39.18				5-1		
3 39.43 30	29	28	27	26 AZA 25504 Vall Swansea	25	
4 39.56				Viderness NOE	AR 031045 R/V 25'	
1 39.67 2 39.76	FHX 078082 SX Walver All Min			A LAND WAY		
3 39.86	32 All Min	33	34	35 Ar 17 35	36 PHX 077371 SX Vaiver All Min SX Waiver All Min	CURRENT TO BY 6/6/2000 B T
4 39,95	PHX 077371 SX Vaiver All Min		M. M. M.		PHX 078995 SX Valver All Min	U 1
		10 s c 10 SCAL but 1 20 30 chains to	the inch	WARNING S' This plat is the Bureau's Accord of Ti only as a greate display of the tear of the tear of the services of the effects by leave the research of the sate. After to the secentral survey information.	TATEMENT Itle, and should be used shift acrey date. Re- need to the control of the control as on other bodies of a for official survey	T. 10 N R. 16 W

